

Auto-assess

Keith Williams

PRIMAVERA workshop 25/11/15

© Crown copyright Met Office



Auto-assess: Background and aims

- Development began in 2006 (although some elements have existed since early-1990's).
- Development has been unfunded (one scientist responsible for control code; one scientist for each assessment area).
- Primary aim is to produce a comprehensive set of metrics & diagnostics to inform model development.
- Although currently climate focused, future development may extend capability to shorter timescales (where specific forecast-ob time matching is not required).



Auto-assess: Current status

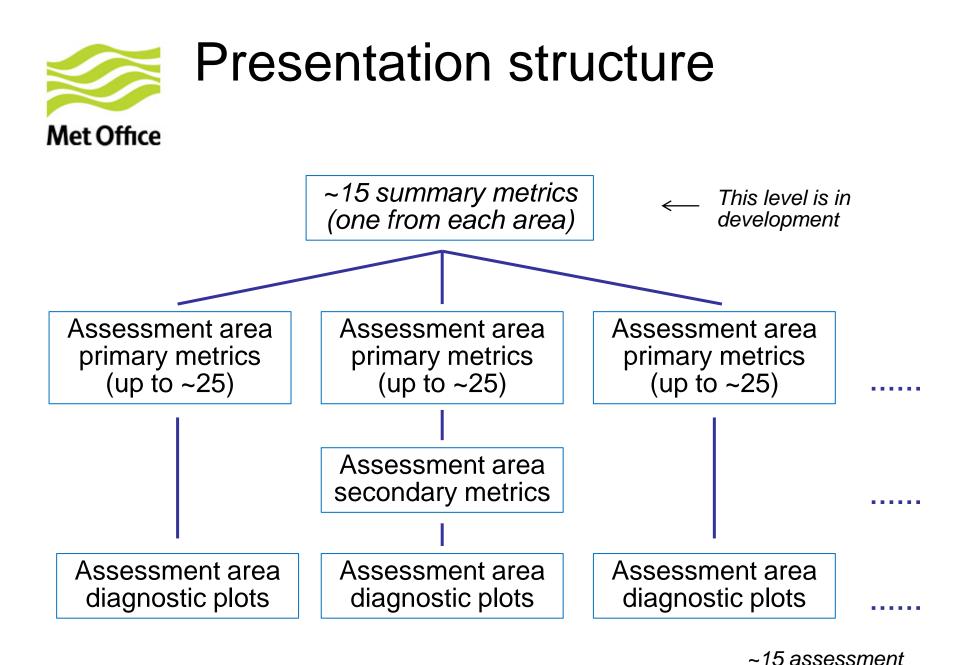
- Produces a reasonable set of metrics & diagnostics, although there are some omissions.
- Scientific development currently frozen whilst code is re-written in Python using the IRIS library (<u>http://scitools.org.uk/iris/</u>).
- Aim to produce a first external release to UM user community in early 2016.



Current & *planned* assessment areas

- Global tropospheric circulation
- Conservation
- Clouds & radiation
- Hydrological cycle
- Asian monsoon systems
- MJO
- ENSO
- Processes over Africa
- Tropical cyclones
- Mid-latitude storm tracks and blocking
- Stratosphere
- Land surface
- Aerosols
- Ocean
- Sea Ice

© Crown copyright Met Office



areas



 <u>http://collab.metoffice.gov.uk/twiki/bin/viewfile/Static/dev</u> elopment/AutoAssess/antie_v_antic/index.html

 <u>http://collab.metoffice.gov.uk/twiki/bin/viewfile/Static/dev</u> <u>elopment/AutoAssess/aoqmg_aorie_aorig_aorih_v_anti</u> <u>e/index.html</u>



Auto-assess: Future work

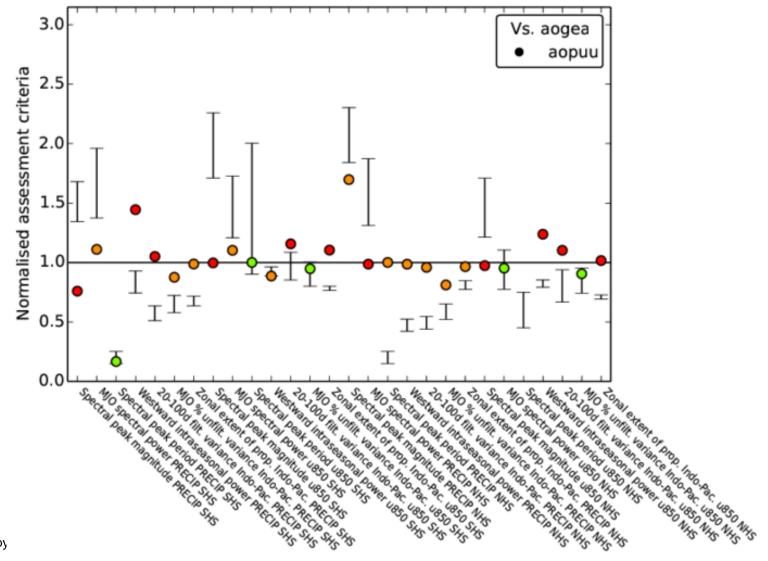
- Currently assumes native UM file format (pp), but PRIMAVERA funding will allow a re-write in 2016 to enable CF-netCDF input at well.
- Following this, the intention is to merge with ESM-ValTool, using the python-IRIS library as a backend.
- Ongoing development of metrics/diagnostics.
- Development of 'summary level' view.
- Document in a paper.



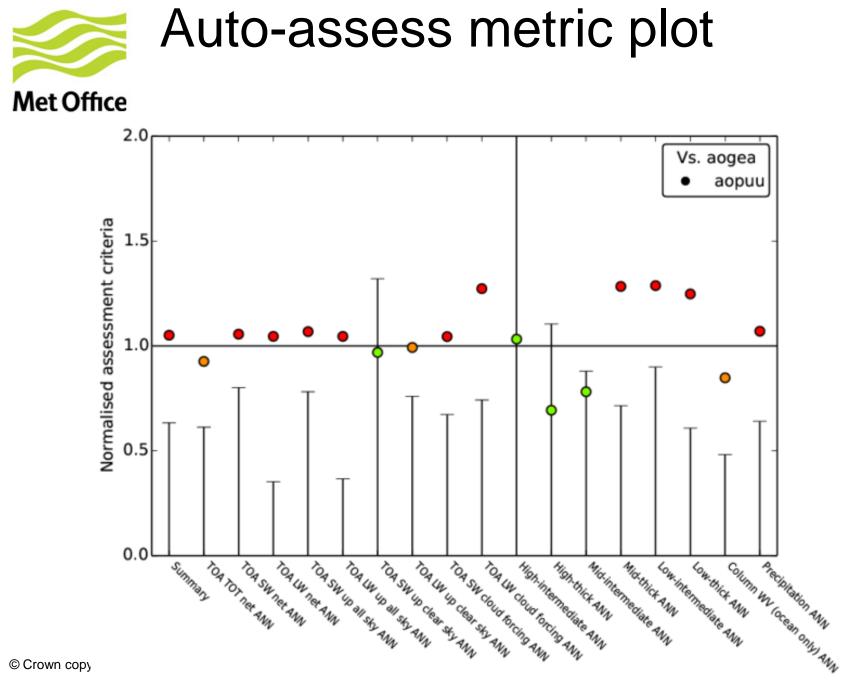
© Crown copyright Met Office

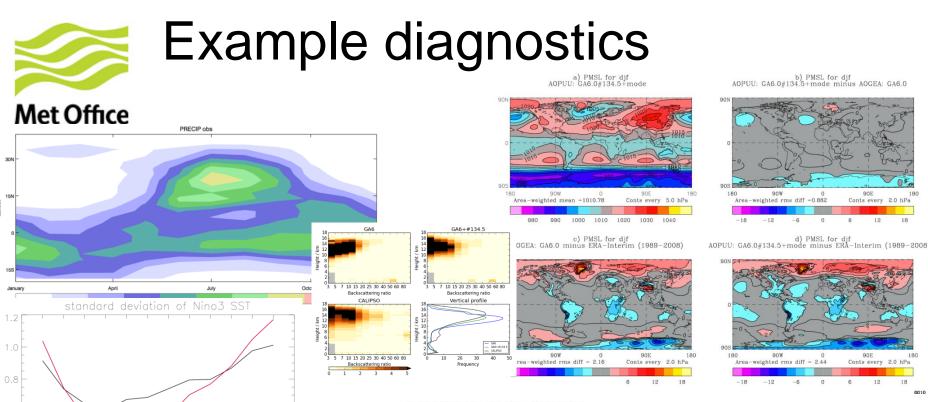


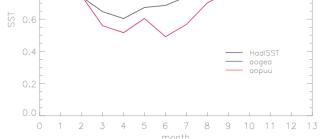
Met Office




© Crown copy



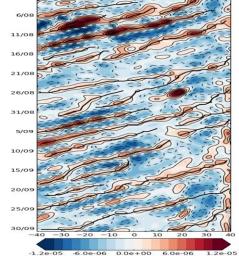






0.5 1.5 2.5 3.5 4.5 5.5 6.5 7.5 8.5 9.510.51.52.53.54.55.516.517.518.519.520.521.52.53.5 Local time of maximum in diurnal harmonic of precipitation / hour

AEW CV Hovmoller aopuu 1989 1/08



Equatorial Space-Time Spectra

